

## Pingo Canadian Landmark

Review of the Proposed Inuvik-Tuktoyaktuk Highway September 2012




## Background

PCL established in 1984 under the IFA

Protected and managed as a National

Historic Site

Covers 16 km²
and includes
Ibyuk and Split
Pingos







- Programs are run in the communities and schools
- Environmental monitoring in place





 Boardwalk recently constructed to increase opportunities for visitors and tour operators



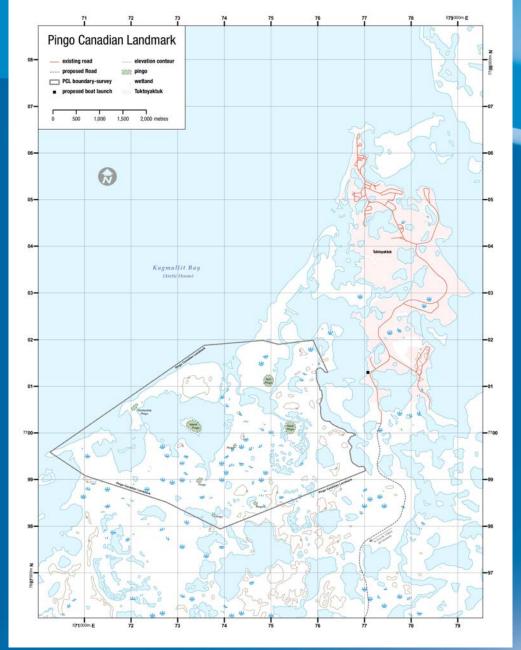




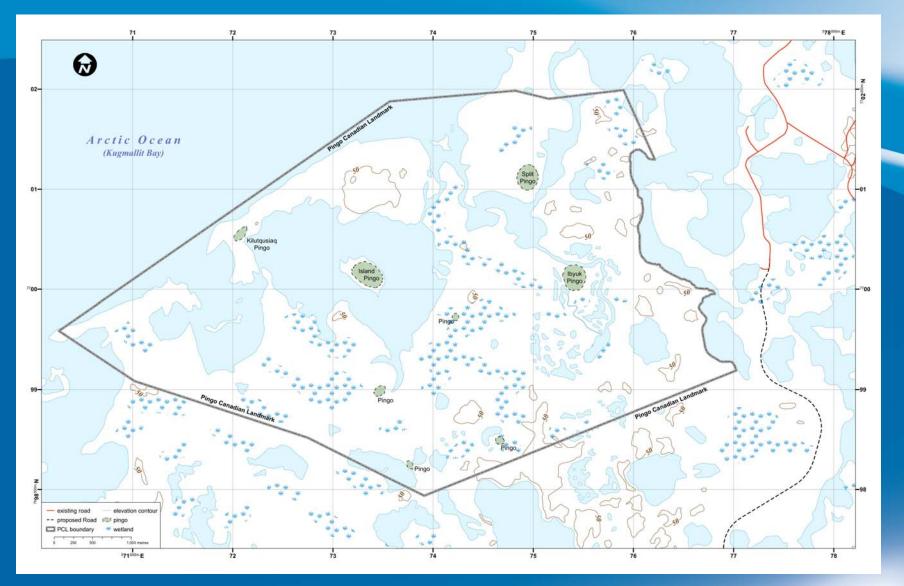
















## Concerns

Potential impacts from noise and dust

 Potential impacts from travellers hiking off the highway to the pingos



## Mitigations

 No additional mitigations proposed for dust or noise

 Location of pullout near the PCL to manage potential impacts to tundra terrain









